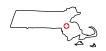
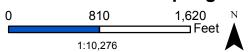




Lake Massapoag Sharon, MA



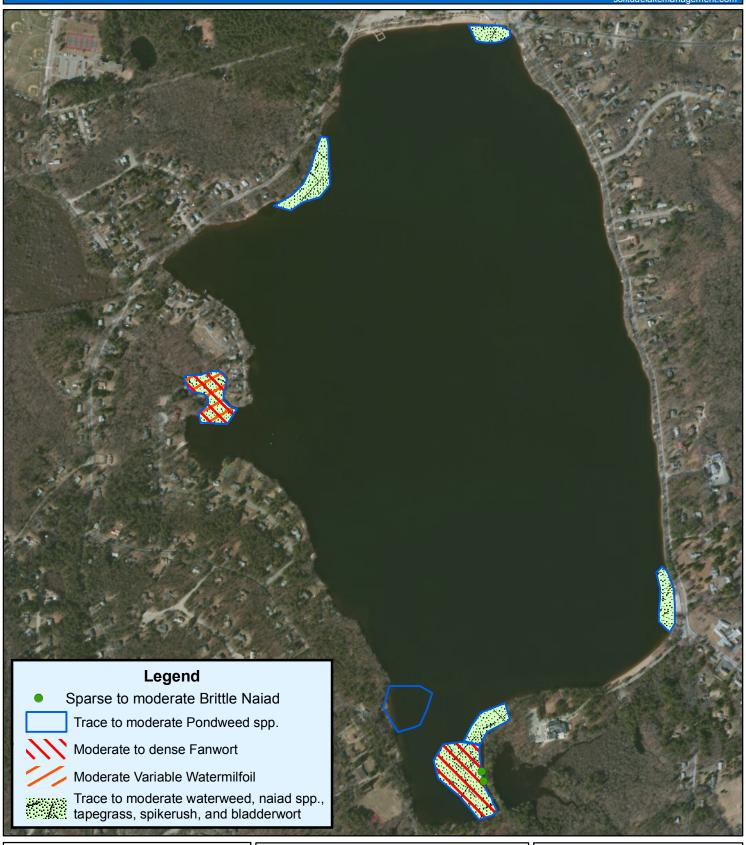
Lake Massapoag



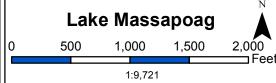
Map Date: 10/12/21 Prepared by: DM Office: SHREWSBURY, MA

FIGURE 1: 2020 Vegetation Assemblage





Lake Massapoag Sharon, MA Norfolk County 42.10334°, -71.17713°



Map Date: 08/10/2020 Prepared by: AM Office: SHREWSBURY, MA

FIGURE 1: FANWORT & VARIABLE WATERMILFOIL SURVEY





Massapoag Lake

Sharon, Massachusetts [Norfolk County] 42.101925°, -71.177801°

MASSAPOAG LAKE

0 370 740 1,480 Feet

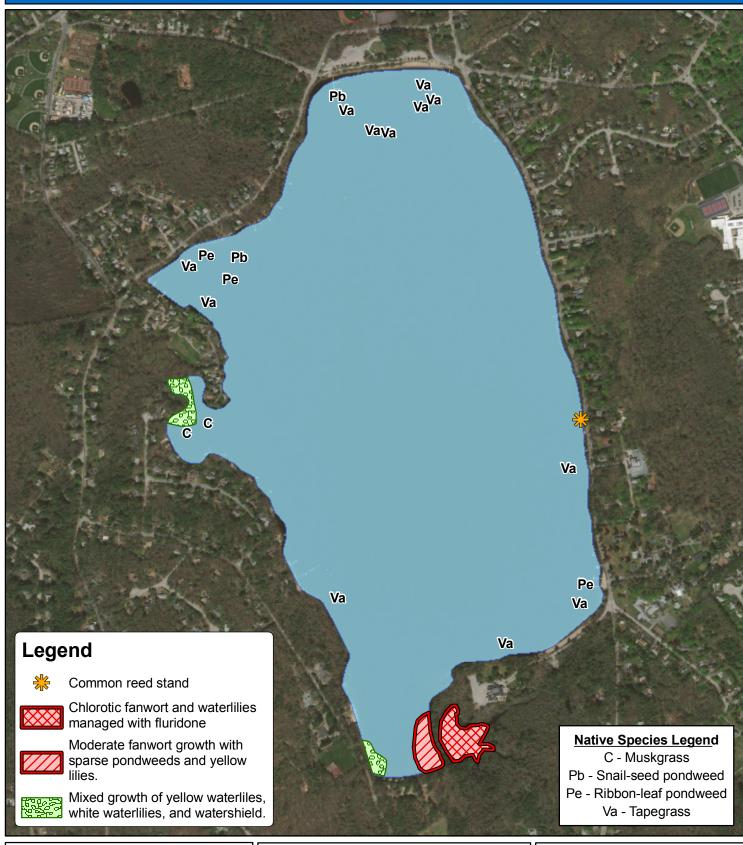


Date: 8/9/2019 File: Massapoag_CC_MHSurvey_072419

Prepared by: KM Office: Washington, NJ

FIGURE 1: 2018 Vegetation Assemblage





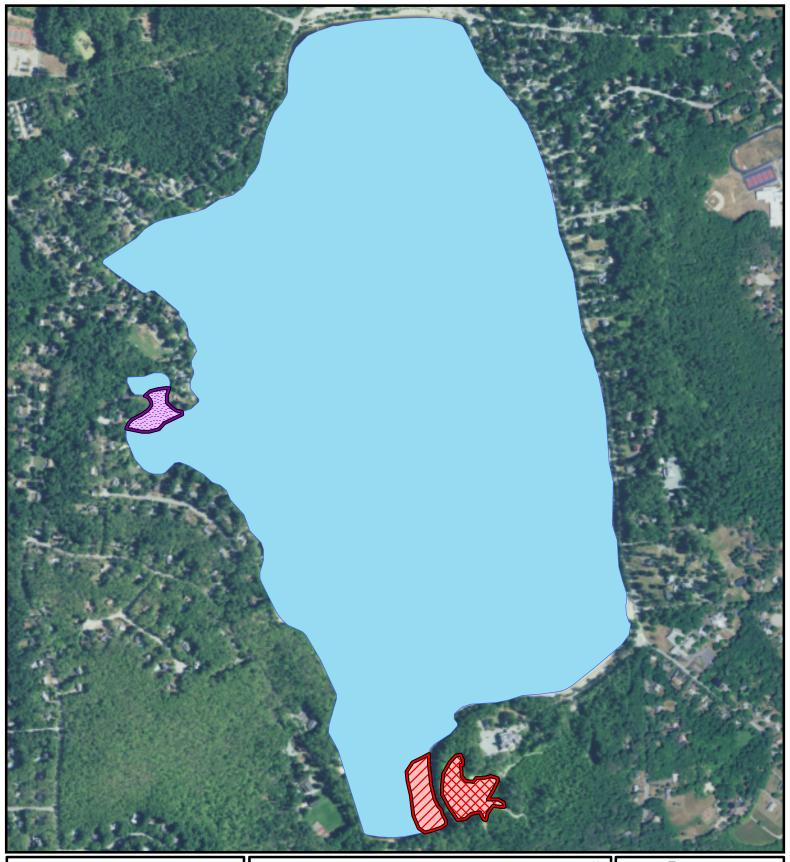
Lake Massapoag

Sharon, MA Norfolk County 42.10334°, -71.17713°



Lake Massapoag

0 500 1,000 1,500 Feet N Map Date: 08/31/18 Prepared by: MS Office: SHREWSBURY, MA



Lake Massapoag

Fanwort and Variable milfoil

Locations

FIGURE: SURVEY DATE: MAP DATE: 9/11/17 9/15/17

Legend:

Legend



Dense fanwort with dense waterlily around shoreline

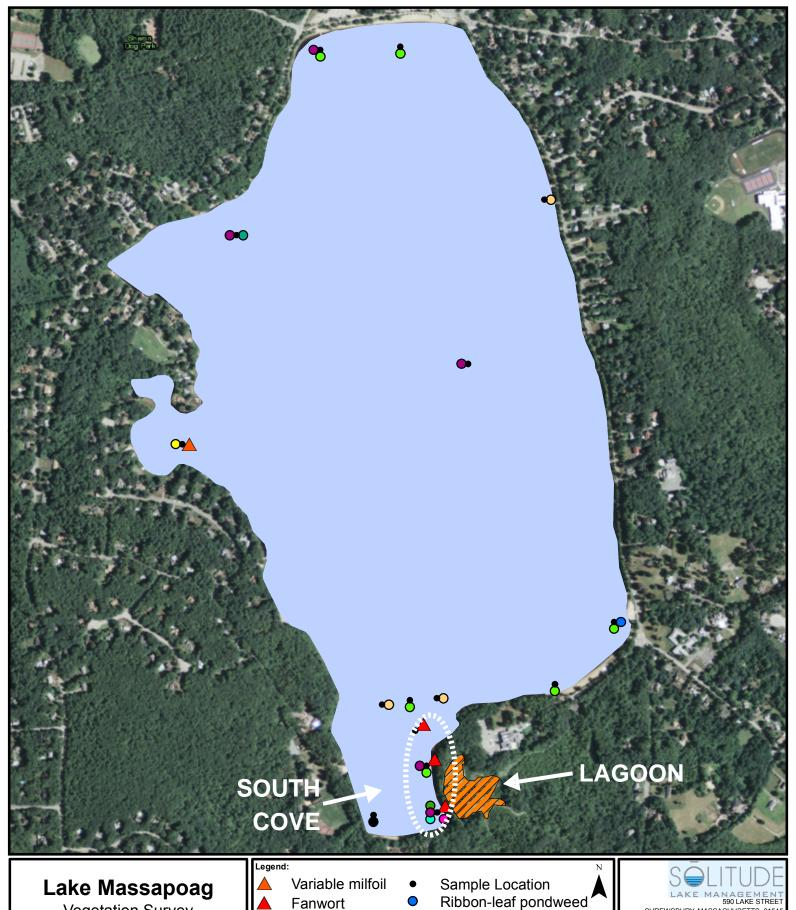


Scattered fanwort patches



Sparse variable milfoil plants within shallow water





Vegetation Survey

FIGURE: SURVEY DATE: MAP DATE: 11/1/16 9/12/16

Dense Fanwort O & White lily

- Yellow lily
- Marsh seedbox
- Stonewort Muskgrass
- Clasping-leaf pondweed
- **Tapegrass**
- Snailseed pondweed
- Floating bladderwort Common bladderwort

